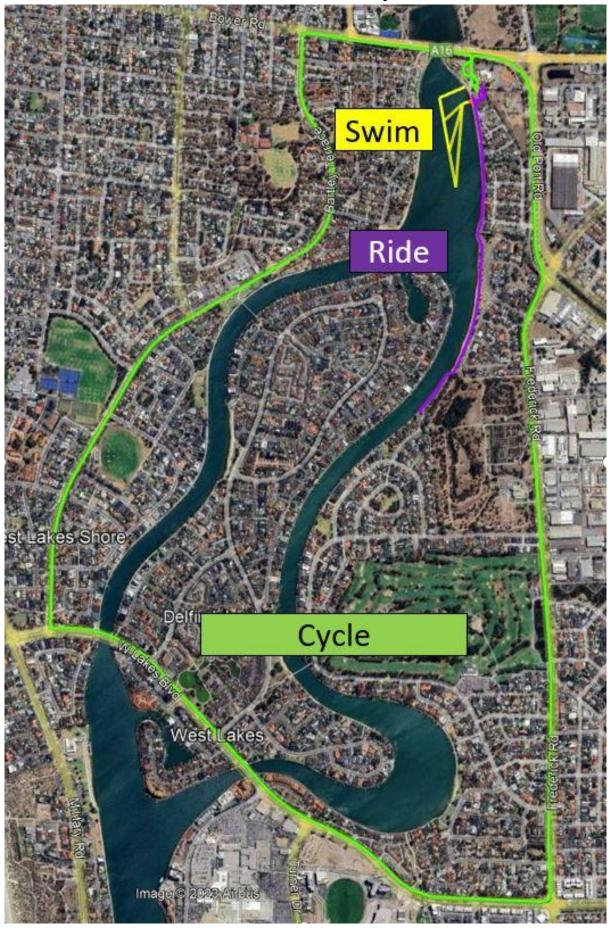
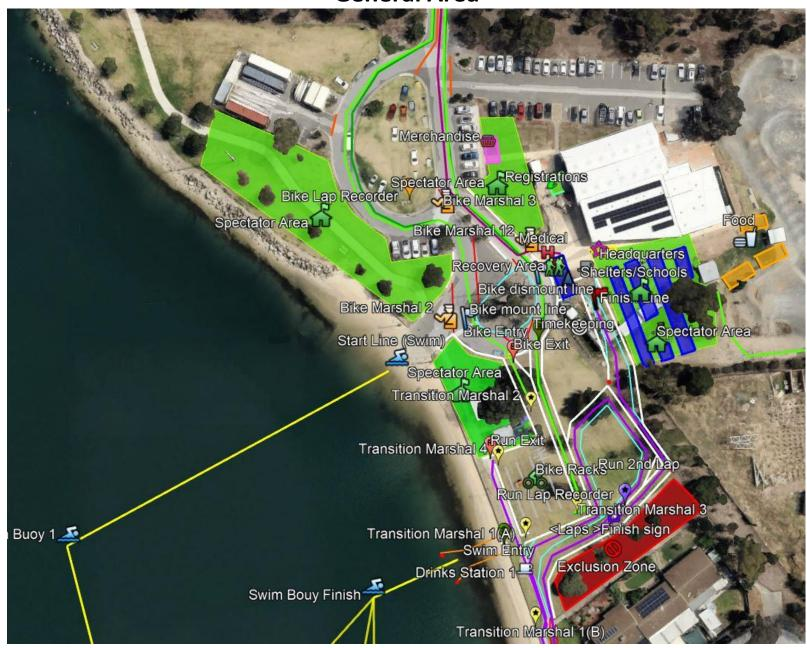
Full Course Loop



General Area



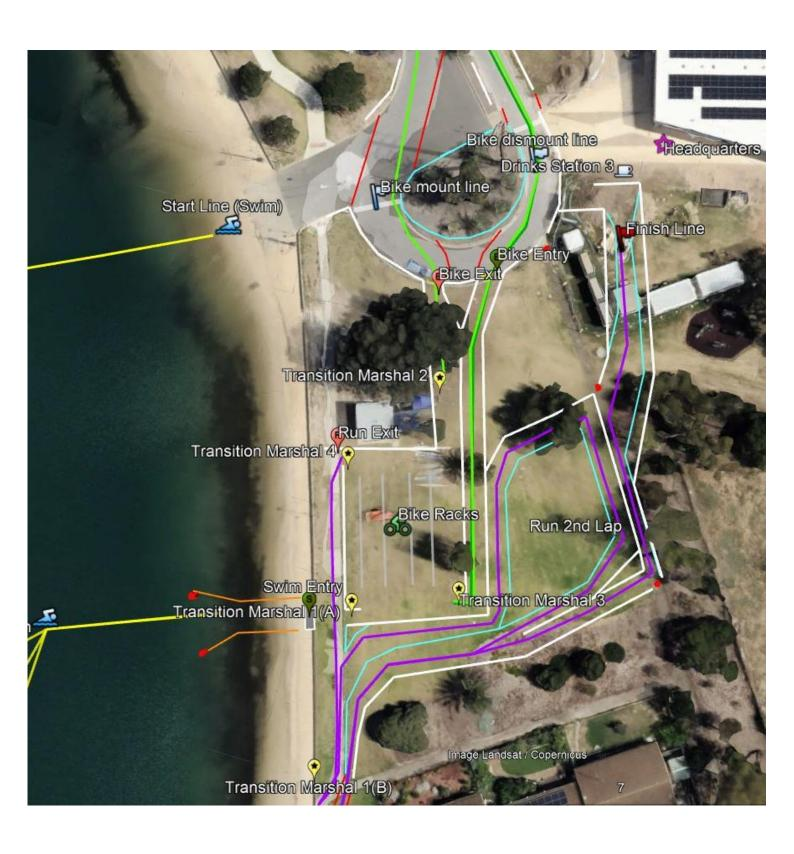
Finish Area



Spectator areas

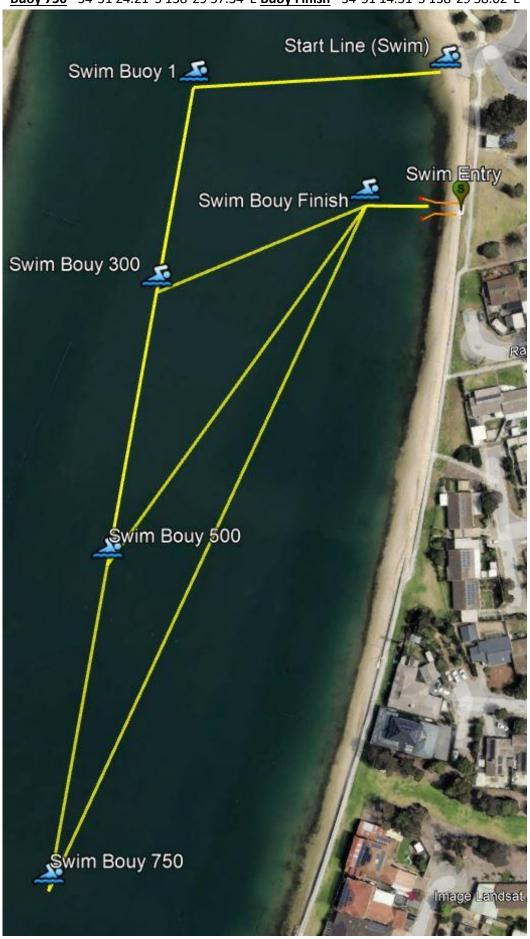


Transition Map Swim, Bike, Run

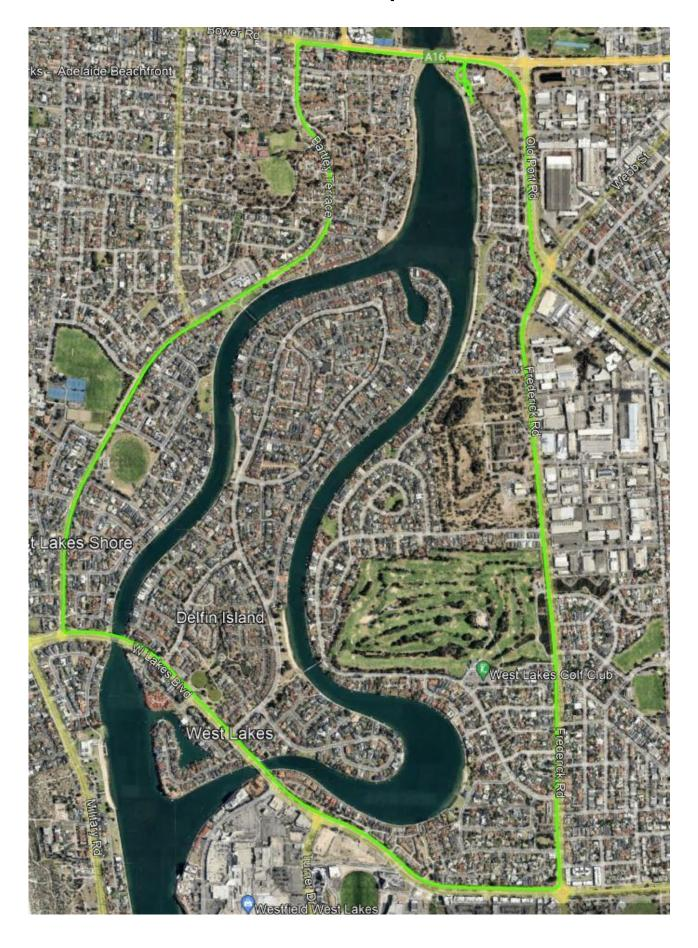


Swim Loop

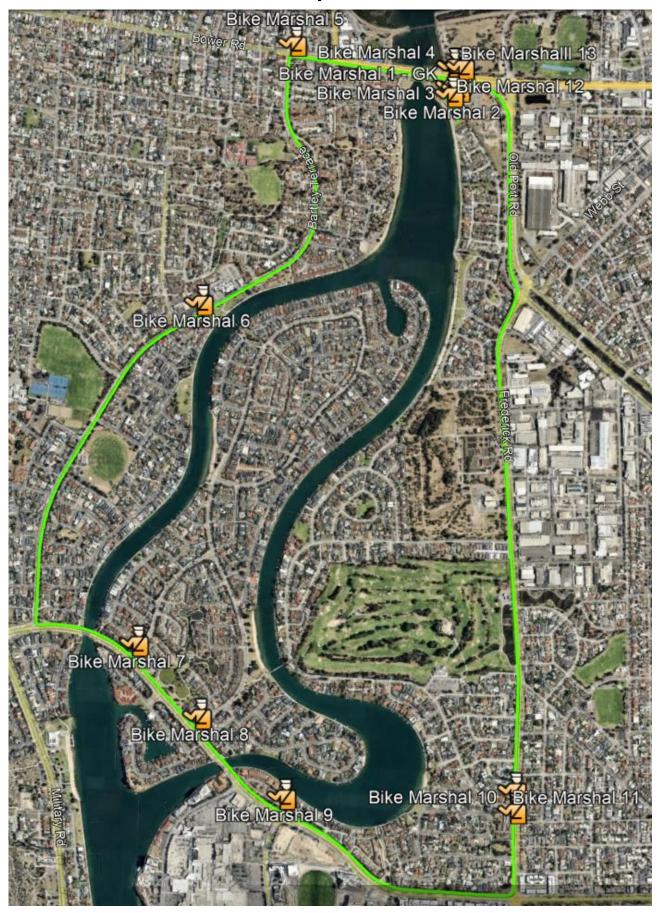
<u>Buoy 1</u> - 34°51'13.87"S 138°29'54.76"E <u>Buoy 300</u> - 34°51'16.56"S 138°29'55.44"E <u>Buoy 500</u> - 34°51'20.08"S 138°29'56.31"E <u>Buoy 750</u> - 34°51'24.21"S 138°29'57.34"E <u>Buoy Finish</u> - 34°51'14.51"S 138°29'58.02"E



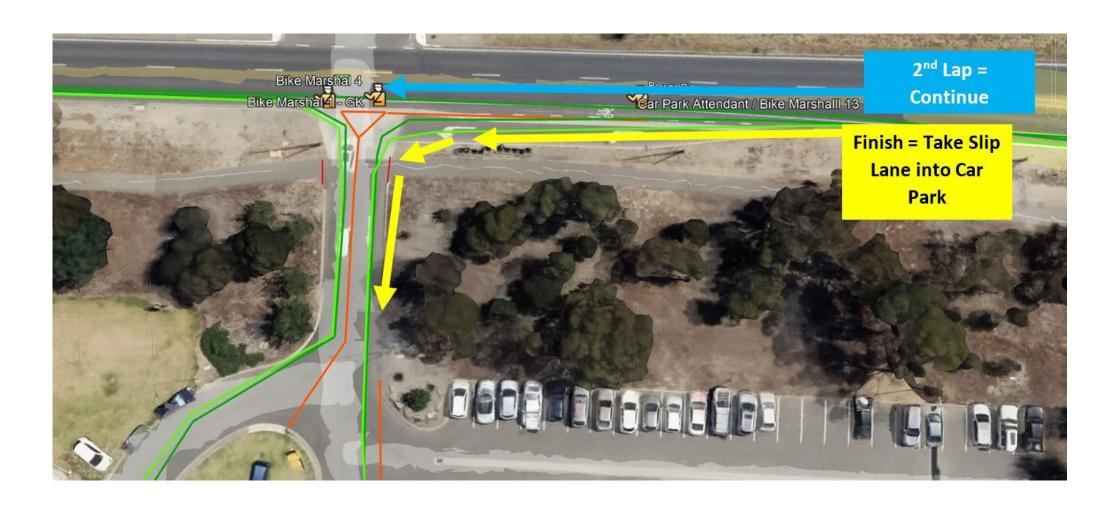
Bike Loop



Bike Loop Marshals



Bike 2nd Lap or Finish

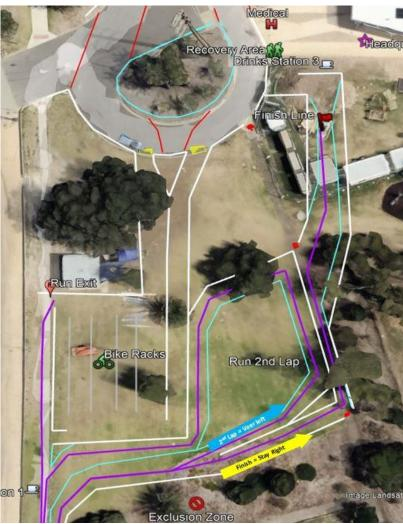


Bike Mount / Dismount



Run Lap







Car/Bus Parking

Unfortunately, the parking area on the Northern Side of Bower Road is unavailable – and no competitor parking in or around Headquarters.

Please note other parking areas in blue – some walking distance will be required – Please cross safely at Traffic Lights

